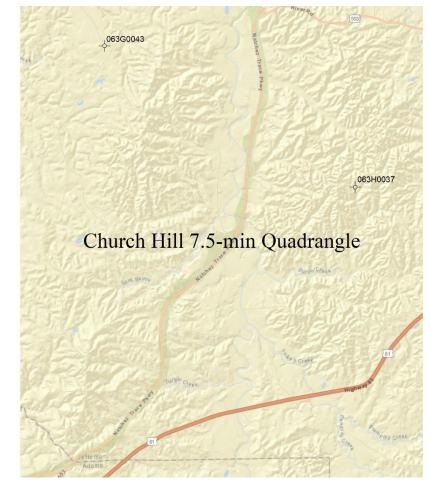
ACCOMPANYING TEST HOLE RECORDS FOR THE GEOLOGIC MAP OF THE CHURCH HILL 7.5 MINUTE QUADRANGLE IN JEFFERSON AND ADAMS COUNTIES, MISSISSIPPI



The following are descriptions of samples taken from cuttings, a 5-inch scale geophysical well log, and a lithostratigraphic log from test holes drilled with 10-foot stems during the geologic and stratigraphic study of the Church Hill 7.5 minute quadrangle. The prefix 063 precedes these test holes as a numeric designation for boreholes drilled in Jefferson County. A letter follows the numeric designation, which corresponds to a geographic grid of the county based on the Public Land Survey System as prescribed by the Mississippi Department of Environmental Quality (MDEQ) Office of Geology's Environmental Geology Division. The following borehole data and samples are catalogued and stored in the MDEQ Office of Geology's core and sample library and are available for public inspection.



Test Hole Index Map:

063G0043 (Eugene Bates #1)

Location: @ SE Corner of Section 37, Township 9 North, Range 1 West, go 975' N ASL, Thence 695' W @RA

GPS Coordinates: N 31°44'20.6", W 91°13'26.0"

Elevation: 216 feet MSL (LIDAR Data)

Date: March 26-27, 2019

Purpose: Drilled 210 feet for stratigraphic information. Electrical log from 0-210 feet.

Depth (Feet)

Descriptions

0-10 Loess.



10-20 Loess.



20-30 Loess.

30-40 Loess.

40-50 Top of stem: Loess Bottom of stem: Silt, reddish brown, clayey, iron manganese nodules.

50-60 Silt, reddish brown, clayey, iron manganese nodules. Driller: "Some sand"





60-70 Silt, reddish brown, clayey, iron manganese mineralization.

70-80 Top of stem: Sand, khaki to gray, clayey, slightly oxidized. Bottom of stem: Sand, khaki to gray, fine grained, coarsens to pea gravel, chert, quartz.

Large sample collected.

80-90 Gravel, brown to white, gray, black, chert, quartz, up to 1 inch in diameter, sandy.

Large sample collected.

90-100 Gravel, brown to white, gray, black, chert, quartz, up to 1 inch in diameter, sandy.





100-110 Gravel, brown to white, gray, black, chert, quartz, up to 1 inch in diameter, sandy.



-----End Day-----End Day-----

Poor recovery, sample contaminated

120-130 Gravel, brown to white, gray, black, chert, quartz, fragments up to 1 inch in diameter, sandy.

130-140 Gravel, brown to white, gray, black, chert, quartz, fragments up to 1 inch in diameter, sandy.

140-150 Gravel, brown to white, gray, black, chert, quartz, fragments up to 1 inch in diameter, sandy.

150-160 Sand, khaki, coarse-grained, graveliferous, heavy minerals.

160-170 Gravel, brown to white, gray, black, chert, quartz, fragments up to 1 inch in diameter, sandy.

- 170-180 3 feet: Gravel, brown to white, gray, black, chert, quartz, fragments up to 1 inch in diameter, sandy.
 - 7 feet: Clay, khaki to gray, stiff.





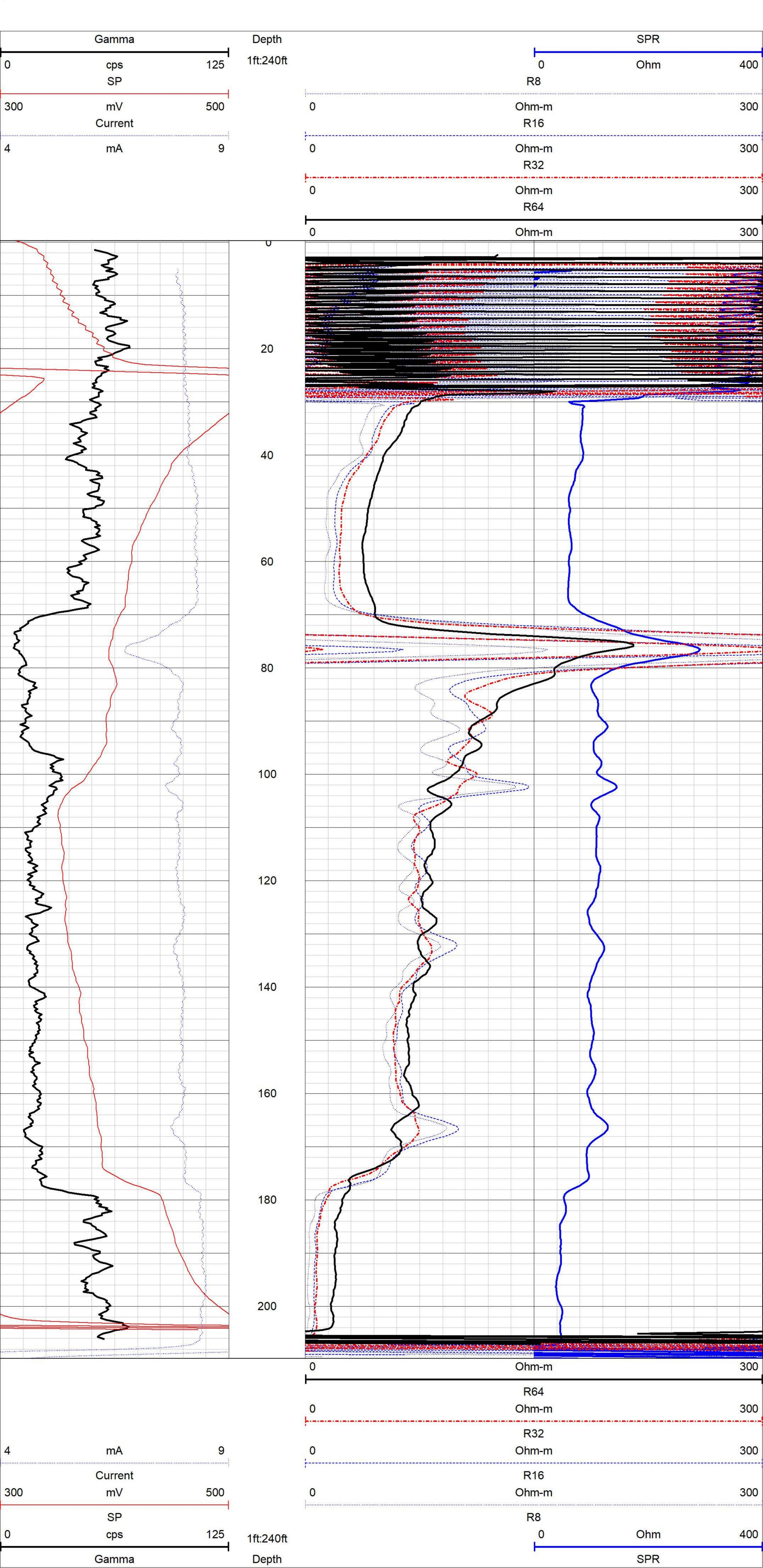
180-190 Clay, grayish green, stiff

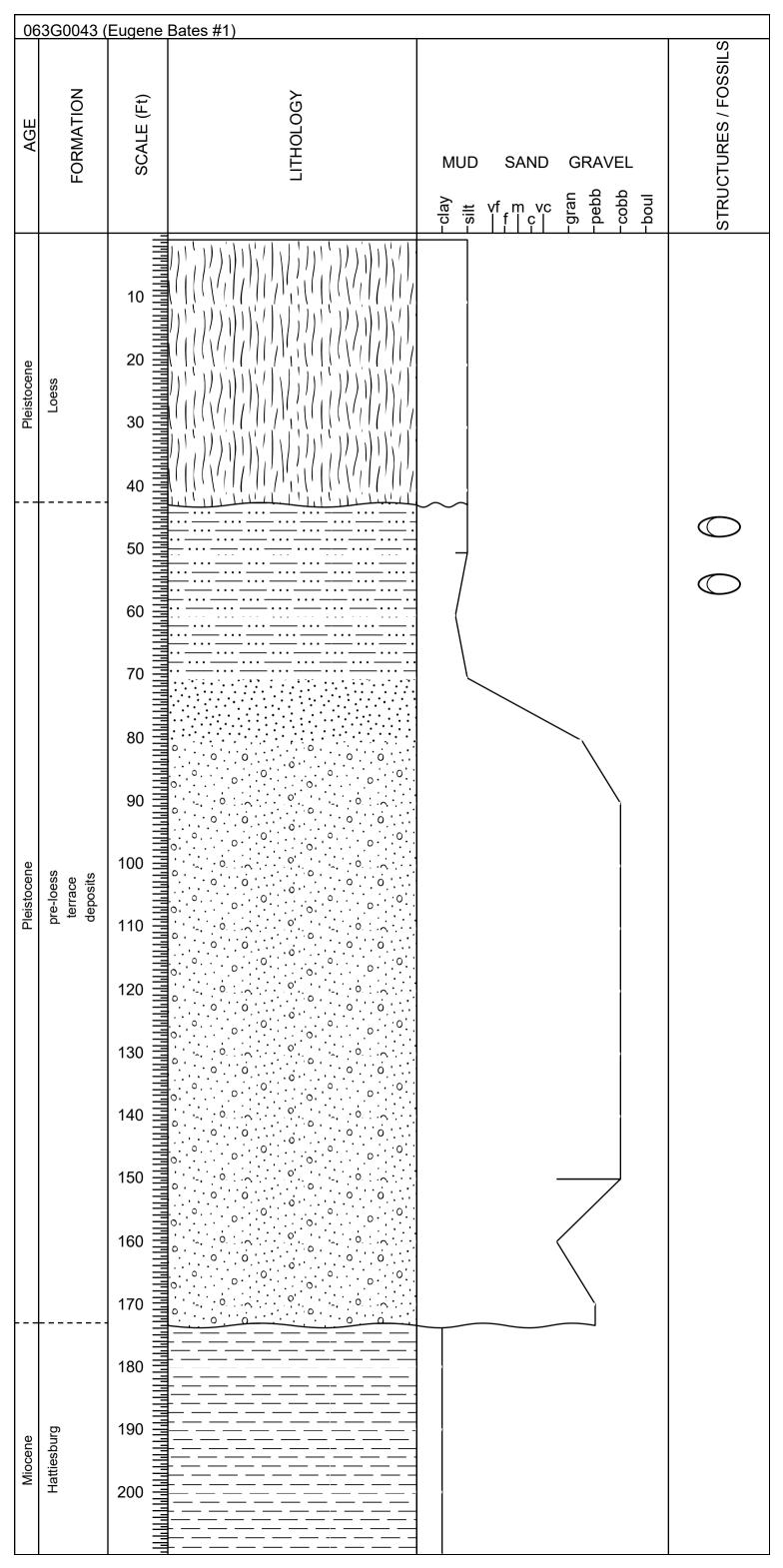


190-200 Clay, blueish gray to blueish green, stiff

200-210 Clay, blueish gray to blueish green, stiff.

ELD123063G0043B	ELD			0043A	ELD523063G0043A		
210	0	Hole	Upen	210	0	5.000"	ר ו
	FROM	WGT.	SIZE	TO	FROM		NO.
		ECORD	CASING RECORD		CORD	REHOLE R	RUN
				eard, GIT	Jonathan Leard, GIT	WITNESSED BY	WITNE
				Andrew Newcomb, RPG	Andrew Ne	RECORDED BY	RECOR
JEFFG0043		File #	MOG File #		Trey Magee	ER	DRILLER
moog22jefferson		Digital File Name	Digital	nes, RPG	James Starnes,	GIST	GEOLOGIST
		ed at	Log Spliced at			EER	ENGINEER
		. TEMP.	MAX. REC. TEMP		210'	DEPTH-LOGGER	DEPTH
Hole Full			LEVEL		210'	DEPTH-DRILLER	DEPTH
		TY		GR,SP,SPR,CUR,R8,R16,R32,R64	GR,SP,SPF	,OG	TYPE LOG
		ITY	SALINITY		1	0	RUN No
Drilling Mud		JID IN HOLE	TYPE FLUID IN H	019	27 March 2019		DATE
G.L. 216'					Ground Level	DRILLING MEAS. FROM	DRILLI
D.F.		M	ABOVE PERM. DATUM	ABOVE	Ground Level	LOG MEAS. FROM	LOG M
K.B.	216' lidar		ELEVATION		MSL	PERMANENT DATUM	PERMA
G-0043		E 1W	RGE	TWP 9N	SEC 37		
E-LOG FILE #		ASL,	y ***GPS go 975' N	LOCATION 31 44 20.6 N / 91 13 26.0 W ***GPS*** @ SE Corner of Section 37 go 975' N ASL, Thence 695' W @RA	LOCATION 31 44 20.6 N @ SE Corne Thence 695'	e of Geology	Office
		TE MS	STATE	Jefferson	COUNTY		2
				Bates #1	WELL I D		
	Surface		ffice of Ge	Mississippi Office of Geology -	CLIENT)	
iental	Environmental		ffice of Ge	Mississippi Office of Geology	COMPANY		
EOLOGY	P		FFICE	IOFF	SIPP	ISSISSI	





LithologiesSymbolsBase BoundariesImage: ClayImage: ClayNodules and concretionsImage: ClayImage: ClayImage:





Loess



063H0037 (Trisha Geoghegan #1)

Location: @SW Corner of Section 60, Township 9N, Range 1E, go 1280'E ASL, Thence 1525' N @RA

GPS Coordinates: N 31°46'53", W 91°13'38.9"

Elevation. 339 feet MSL (LIDAR Data)

Date: March 25, 2019

Purpose: Drilled 230 feet for stratigraphic information. Electrical log from 0-220 feet.

Depth (Feet) Descriptions

0-10 8 feet: Gravel, tan to brown, chert, quartz. Sand, red to tan, medium to coarsegrained, quartzose. 2 feet: Clay, khaki, stiff, ironstone at sand clay contact. Image



10-20 Sand, reddish khaki, medium to coarsegrained, quartzose. Pea gravel, chert, quartz.



20-30 Sand, reddish khaki, medium to coarsegrained, quartzose, limonitic. Pea gravel, chert, quartz.

30-40 Sand, reddish khaki, medium to coarsegrained, quartzose. Gravel, chert, quartz.

40-50 Sand, reddish khaki, coarse-grained, quartzose. Gravel, chert, quartz.

50-60 Sand, reddish khaki, coarse-grained, quartzose. Gravel, chert, quartz.

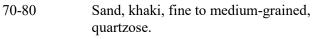
Poor sample recovery.



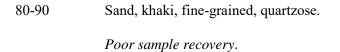


60-70 Sand, khaki, fine to medium-grained, quartzose.

Poor sample recovery.



Poor sample recovery.



90-100 Sand, khaki, fine-grained, quartzose.

Poor sample recovery. Float sample.










100-110 Sand, khaki, fine-grained, quartzose.

Poor sample recovery. Float sample.





Poor sample recovery. Bagged sample highly contaminated.

120-130 Sand, khaki, medium to coarse-grained, quartzose. Pea gravel, chert, quartz, manganese staining.

130-140 Sand, white to tan, fine-grained, clayey, silty, quartzose.



140-150 Sand, white to tan, coarse to very coarsegrained. Gravel, angular, chert, quartz.

Large sample taken.

150-160 Sand, white to tan, coarse to very coarsegrained. Gravel, angular, chert, quartz.

160-170 Sand, white to tan, coarse to very coarsegrained. Gravel, angular, chert, quartz.

170-180 Sand, white to tan, coarse to very coarsegrained. Gravel, angular, chert, quartz.

Poor recovery.







180-190 Sand, coarse grained

Poor recovery.

190-200 Sand, Coarse-grained, Pea gravel, chert, quartz

200-210 Clay, grayish green, stiff.

210-220 Clay, grayish green, stiff, lignite flakes, carbonized wood.

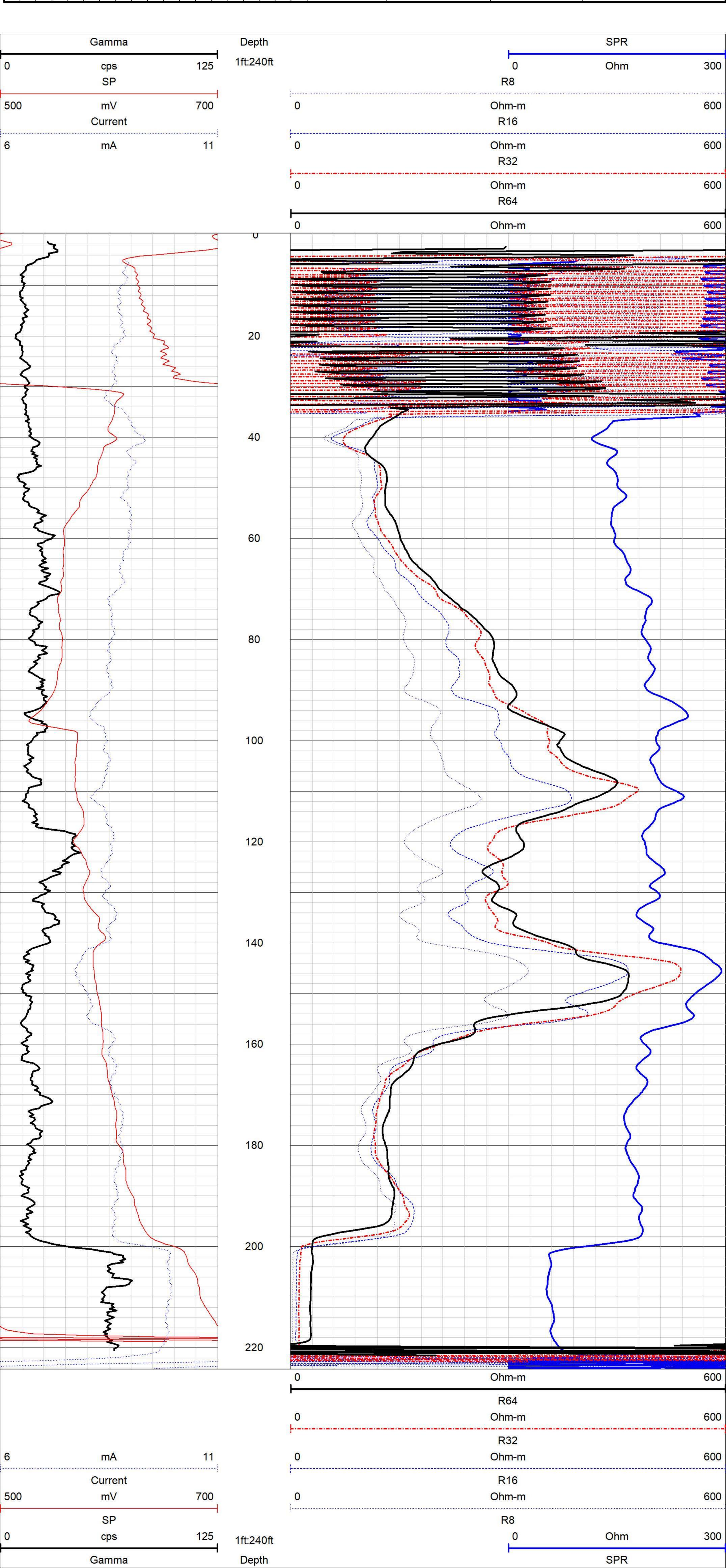


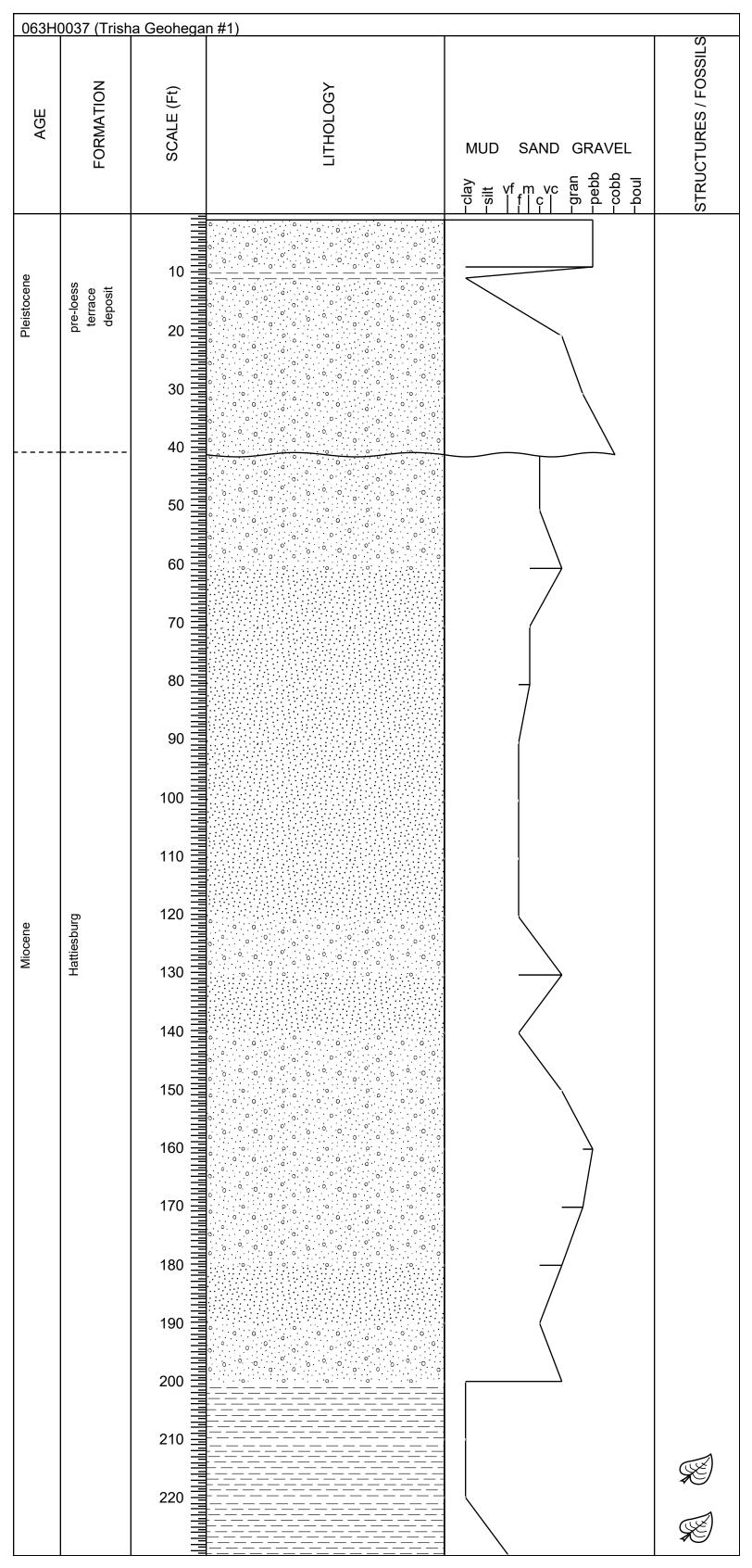
220-230 Top of stem: Clay, gray, stiff, lignite flakes, carbonized wood. Base of stem: Sand.

Poor recovery of sand.



0037B	ELD123063H0037B				[0037A	ELD523063H0037A	6 2	
								2
230'		0'	Hole	Open	230'	0'	5.000" (1
ТО	FROM	FI	WGT.	SIZE	TO	FROM	BIT	NO.
			ECORD	CASING RECORD		CORD	BOREHOLE RECORD	RUN
					eard, GIT	Jonathan Leard, GIT	WITNESSED BY	WITNE
					Andrew Newcomb, RPG	Andrew Ne	RECORDED BY	RECOR
7	JEFFH0037		File #	MOG File #	McKenzie	Archie McH	R	DRILLER
erson	moog12jefferson		Digital File Name	Digital	Starnes, RPG	James Star	GIST	GEOLOGIST
			ed at	Log Spliced at		3	EER	ENGINEER
			. TEMP.	MAX. REC. TEMP		220'	DEPTH-LOGGER	DEPTH-
	Hole Full			LEVEL		230'	DEPTH-DRILLER	DEPTH
			ГҮ		SPR,CUR,R8,R16,R32,R64	GR,SP,SPF	OG	TYPE LOG
			TY	SALINITY		1)	RUN No
a - 19	Drilling Mud	×-4	TYPE FLUID IN HOLE	TYPE FLU	2019	26 March 2019		DATE
	G.L. 339'					Ground Level	DRILLING MEAS. FROM	DRILLI
	D.F.		UM	ABOVE PERM. DATUM	ABOVE F	Ground Level	LOG MEAS. FROM	LOG MI
	K.B.	339' lidar		ELEVATION	H	MSL	PERMANENT DATUM	PERMA
0037				RGE	TWP 9N	SEC 60		
FILE #	E-LOG		*** E ASL,	***GPS 30 1280']	LOCATION 31 42 06.2 N / 91 08 45.8 W ***GPS*** @ SW Corner of Section 60 go 1280' E ASI Thence 1525' N @RA	LOCATION 31 42 06.2 N @ SW Corne Thence 1525	of Geology	Office
			FE MS	STATE	Jefferson	COUNTY		
				n #1	Trisha Geohegan #1	WELL I D		
	Q	Surface		ice of Geo	Mississippi Office of Geology	CLIENT	9	
	Environmental	iviro		ice of Ge	Mississippi Office of Geology	COMPANY		
OGY	FEOL			ICE	IOFFIC	SIPP	ISSISSI	







Symbols

Base Boundaries





Plant material _____ Erosional



Sand and Gravel



Sand